In Search of Bayley-Hazen





ithin the Northeast Kingdom are remnants of a Revolutionary War era military road. Proposed and started in 1776 by Colonel Jacob Bayley, continued in 1779 and later abandoned by General Moses Hazen, the road — and what remains of it — extends from Wells River in a northwesterly direction to what is now known as Hazen's Notch.

For sure, exploration of the road is accomplished far better by mountain bike and hybrid than by motor vehicle. Small details, historical markers, grave sites and monuments that still recall the events of long ago may escape the eye when barreling along in a car but will not be missed by bike. As inveterate touring cyclist Josh Lehman reminds us, "bicyclists travel fast enough to span the forest but slow enough to spot the trees."

Much of the original route can be followed using existing roads, the majority of which remain unpaved. Indeed, the character of the original road as described in the 1959 Northeast Vermont Development Association (NVDA) booklet, *Bayley-Hazen*

Military Road - 1776 & 1779, aptly describes what cyclists will find today.


"It makes no concessions to comfort or convenience, and very few even to the law of gravity. It goes as straight as possible, regardless of grade, like an old Roman road, but by no means regardless of that bogey of the early road builders in New England. In general it keeps on the ridge-tops, dodging the wet spots as much as possible, crossing brooks and larger streams at right angles, almost never following them."

Sound like fun? Then let's get started in search of Bayley Hazen.



he history of the Bayley-Hazen Military Road begins with the ill-starred campaign of 1775-1776 during which Benedict Arnold and Richard Montgomery attempted to capture Canada. The American army urgently needed reinforcements and supplies to continue the siege of Quebec, and Bayley, head of the frontier militia and a resident of Newbury, Vermont, repeatedly wrote to General George Washington urging upon him the importance of constructing a new road that would shorten existing supply routes. Washington, determined to act without the approval of Congress, approved construction of the road on April 29, 1776 aware of the critical situation at Quebec, but equally aware that a road to Canada could just as easily facilitate an attack of British troops from the north.

In mid-1776, the campaign in Canada foundered. Washington instructed Bayley to abandon work on the road which had reached a point about six miles



Peacham. There construction lay dormant until April, 1779

when General Moses Hazen of Haverhill, Massachusetts received orders to complete the road in anticipation of another Canadian campaign.

Hazen's men built a blockhouse on Cabot Plains and as the road progressed, they built another six miles farther on in Walden. Still another blockhouse was built at Caspian Lake near Greens-





boro. By late summer, Hazen had reached the notch that now bears his name in the Green Mountains near Westfield where work was halted still some forty miles short of the road's intended destination, St. Johns, Canada.

As a military achievement, the Bayley-Hazen road was not a great one. Instead, it was more of an aggravation to the settlers of Peacham, Ryegate and Newbury, as it could be traveled both ways and the British conducted raids down the road from time to time, as anticipated. In September 1781, two members of an



American scouting party were killed near the block house on Caspian Lake. A memorial to this event can be seen today.

For convenience as well as for tour planning, we've divided our route into three "do-able" sections. The first section goes from Wells River to Danville, a distance of about 22 miles. Section two connects Danville with Craftsbury, a distance of 30 miles. The final leg of the route is 37 miles and will take you from Craftsbury to Montgomery. Accommodations and services may be found at the beginning and end of each route section and sometimes along the way.



In Search of Bayley-Hazen

Wells River to West Danville

Northeastern Vermont
Development Association

PEACHAN AUTHOR O'N

ROUTE DIRECTIONS

Cum		ctions	Miles to next turn
0.0	From the intersection of US Rowells River, ride NORTH on UBayley Hazen Military Road be of Water Street (on your left in River.	S Route 5 (P). NOTE: The gan at what is now the in	ne original ntersection
0.3	LEFT on Bible Hill Road (P). B Hazen Road in 1.7 miles at the Road becomes unpaved 0.3 m and remains unpaved for 1.0 m	Ryegate town line. Baylille west of Interstate 91 o	ey-Hazen
4.2	RIGHT to continue on Bayley-lon left. Ticklenaked Pond acce		
5.6	STRAIGHT on North Bayley-H Becomes Mosquitoville Road (line.		
10.8	LEFT on Schoolhouse Road (J).	1.9
12.7	RIGHT on Kinnerson Lane. (U).	0.2
12.9	LEFT to continue on Kinnerson Road (U) in 0.8 mile at the Pea		rrow Farm 1.2
14.1	LEFT on Peacham-Barnet Roa	ad (P).	0.8
14.9	RIGHT on Peacham-Groton R comes Main Street in 0.2 mile.		m. Be- 0.3
15.2	RIGHT on Bayley-Hazen Road on your right in 0.3 mile.	I (U). Historic Elkins Tave	ern (1787) 0.5
15.7	STRAIGHT on Bayley-Hazen I	Road (P).	0.2
15.9	STRAIGHT to continue on Bay	rley-Hazen Road (P) in P	eacham. 1.7
17.6	LEFT (straight) to continue on Woodward Road in 3.4 miles a		Becomes 4.5

NOTE: Unpaved roads are indicated by (U); paved roads by (P).

22.1 Arrive in West Danville. Route continues on next page.

Distance: Wells River to West Danville, 22.1

miles (14.6 miles are unpaved)

Terrain: Rolling to hilly

Ability levels: Intermediate to advanced

Conditions: Mostly unpaved, some steep hills

Attractions: Tickle Naked Pond, Historic

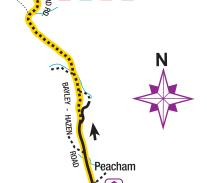
Elkins Tavern

West Danville

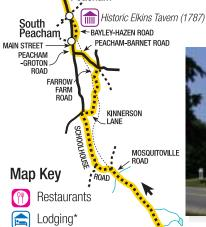
Joes Pond

Services: *Lodging:* Wells River, West Danville; *Camping:* West Danville; *Stores:* Wells River, West Danville; *Restaurants:*

Wells River, West Danville



The agencies, organizations, and individuals involved in development of this guide in no way assume liability or warrant the condition, suitability or appropriateness of the highways indicated for shared bicycle/motor vehicle use. Users of this guide accept all responsibility and risks, inherent and not inherent, associated with its use.





A Campgrounds*

Stores

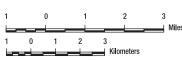
Bike Shops*

Attractions
Conditions

Covered Bridges
Original Boute of

- Original Route of Bayley-Hazen Military Road

*Refer to resource section for exact locations

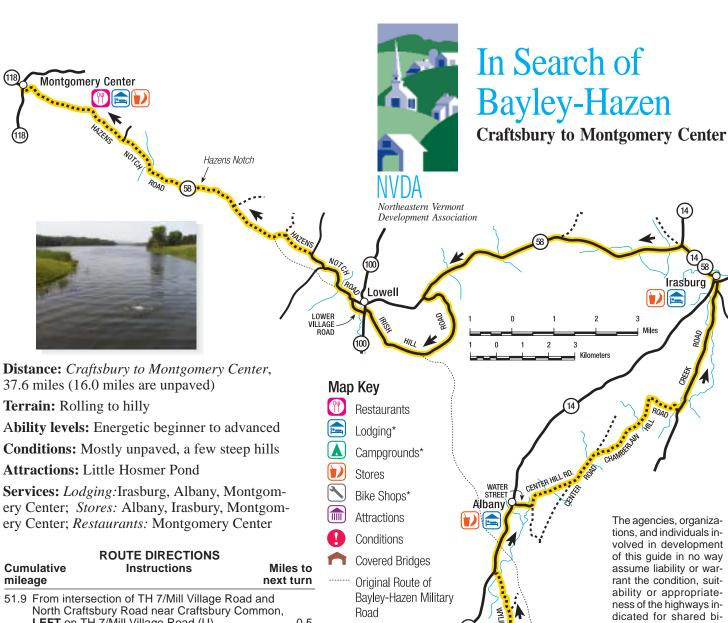




Wells River

Distance: West Danville to In Search of Bayley-Hazen Craftsbury, 29.8 miles (20.8 miles are unpaved) West Danville to Craftsbury **Terrain:** Rolling to hilly Ability levels: Energetic beginner to advanced Little Hosmer Pond Conditions: Mostly un-Craftsbury Outdoor paved, a few steep hills **Attractions:** Monument NORTH CRAFTSBURY memorializing Constant Northeastern Vermont Bliss and Moses Sleeper, Craftsbury Development Association Common Joes Pond, Caspian Lake, Circus Smirkus, Little Hosmer Pond, Craftsbury Outdoor Center Craftsbur Services: Lodging: Greensboro, West Danville, Craftsbury Common; Camping: West Danville; Stores: Greensboro, Greens-**ROUTE DIRECTIONS** boro Bend, Craftsbury, West Danville, Cumulative Instructions Miles to Walden Station; Restaurants: Greensboro, next turn mileage Circus West Danville; Smirkus 22.1 From the intersection of Woodward Road and US Bike shops: Route 2 in Danville, LEFT on US Route 2 (P). 1.1 Craftsbury 23.2 RIGHT on West Shore Road (U). 2.0 Outdoor 25.2 LEFT on Cabot Plains Road (U). 0.5 Center RIGHT to continue on Cabot Plains Road (U) at Bolton Greensboro Monument in _ 0.9 Road on left. memory of 26.6 RIGHT to continue on Cabot Plains Road (U) at Dubray Constant Bliss Road on left. 0.3 and Moses Sleeper 26.9 STRAIGHT to continue on Bayley-Hazen Road (U). 1.1 Greensbor 28.0 RIGHT on Route 215 (P). 1.2 29.2 LEFT on Route 15 (P) in Walden Station. 2.3 31.5 RIGHT on Bayley Hazen-Road (U). 3.0 34.5 LEFT on Noyestar Road (P). 0.1 34.6 RIGHT on Richard's Crossing Road (U). 1.3 CROSSING ROAD 35.9 STRAIGHT on Orton Road (U) 1.0 36.9 LEFT on Main Street (P). 0.5 37.4 LEFT on Cross Street (P) in Greensboro Bend. 0.1 Map Key 37.5 **LEFT** on Route 16 (P). 1.7 Restaurants 39.2 RIGHT on Bayley-Hazen Road (U). 1.3 3 40.5 STRAIGHT on Hardwick Street (P). 1.6 Lodging* 42.1 STRAIGHT on Lake Shore Road (U). Pass monument in Campgrounds3 memory of Bayley-Hazen scouts Constant Bliss and Kilometers Moses Sleeper on right in 0.9 mile. Stores 44.4 STRAIGHT on Richardson Road (U). 2.2 Bike Shops* 46.6 STRAIGHT on Whetstone Brook Road (U) at Circus Walden Attractions 1.3 Station 47.9 LEFT on East Craftsbury Road (P). 0.4 Conditions 48.3 STRAIGHT on Ketchum Hill Road (U). 1.1 Covered Bridges 49.4 LEFT on Creek Road (U) 0.7 Original Route of BAYLEY 50.1 RIGHT on King Farm Road (U). 1.8 Bayley-Hazen Military 51.9 Arrive at intersection of TH 7/Mill Village Road and North Road Craftsbury Road near Craftsbury Common. Route continues on next page. *Refer to resource section for exact locations NOTE: Unpaved roads are indicated by (U); paved roads by (P).

The agencies, organizations, and individuals involved in development of this guide in no way assume liability or warrant the condition, suitability or appropriateness of the highways indicated for shared bicycle/motor vehicle use. Users of this guide accept all responsibility and risks, inherent and not inherent, associated with its use.



Cum	ROUTE DIRECTIONS ulative Instructions age r	Miles to next turn	
51.9	From intersection of TH 7/Mill Village Road an North Craftsbury Road near Craftsbury Comm LEFT on TH 7/Mill Village Road (U).		
52.4	RIGHT on Wylie Hill Road (U).	2.9	
55.3	RIGHT on Route 14 (P).	1.7	
57.0	RIGHT on Water Street (P) in Albany.	0.5	
57.5	LEFT on Center Hill Road (U).	1.3	
58.8	LEFT on Center Road (U).	0.7	
59.5	RIGHT on Chamberlain Hill Road (U).	2.9	
62.4	LEFT on Creek Road (P).	3.4	
65.8	LEFT on Route 58 West (P) in Irasburg.	0.1	
65.9	RIGHT on combined Routes 14 North and 58 (P).	West 1.2	
67.1	LEFT on Route 58 West (P) when combined r divide.	outes 7.0	
74.1	LEFT on Irish Hill Road (P).	4.3	
78.4	LEFT on Route 100 (P).	0.1	
78.5	RIGHT on Lower Village Road (P).	0.6	
79.1	LEFT on Hazens Notch Road (P). Becomes unpaved in 2.0 mile and remains unpaved for 7.7 miles. You will pass Hazens Notch — the western extremity of the Bayley-Hazen Military Road — in 4.9 miles. 10.3		
89.4	RIGHT on Route 118 (P).	0.1	
89.5	Arrive in Montgomery, Vermont.		

NOTE: Unpaved roads are indicated by (U); paved roads by (P).

